
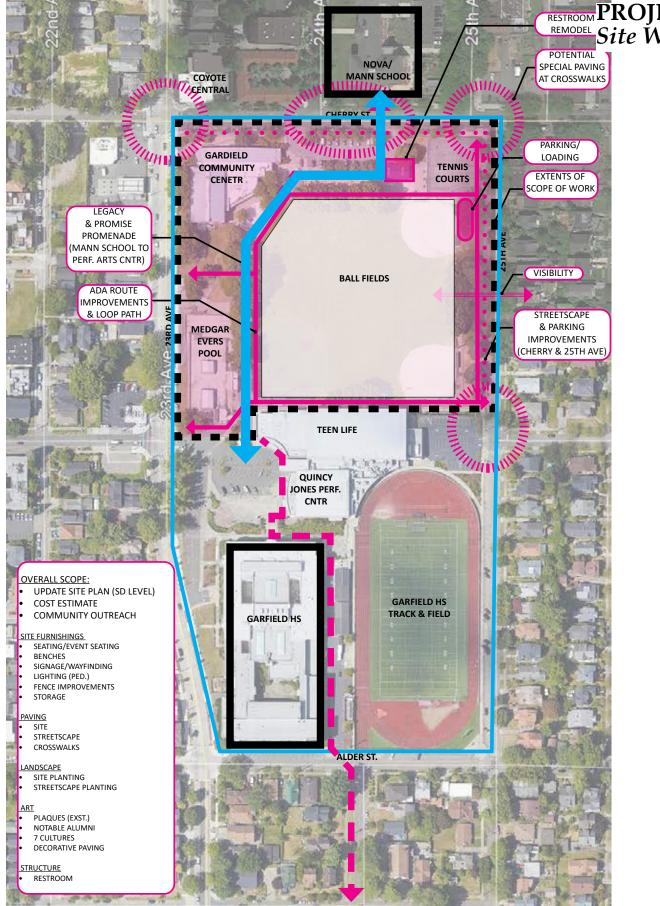
# GARFIELD SUPER BLOCK PARK IMPROVEMENTS 30% DESIGN



SEATTLE DESIGN COMISSION | 16 FEBRUARY 2023 | GARFIELD SUPER BLOCK COALITION, SEATTLE PARKS & RECREATION, SITE WORKSHOP

## **EXISTING SITE CONDITIONS** RESTROOM PROJECT SCOPE PLAN, 2019 REMODEL Site Workshop



# SDC - 30% DESIGN

- **1** | Project History
- 2 | Project Site
- **3** | Pre-Design Previous April 2021 SDC Meeting
- 4 Community Engagement & Funding Update
- 5 | 30% Design Current
  - Overall Site Plan
  - North Site Plan
  - South & East Site Plan



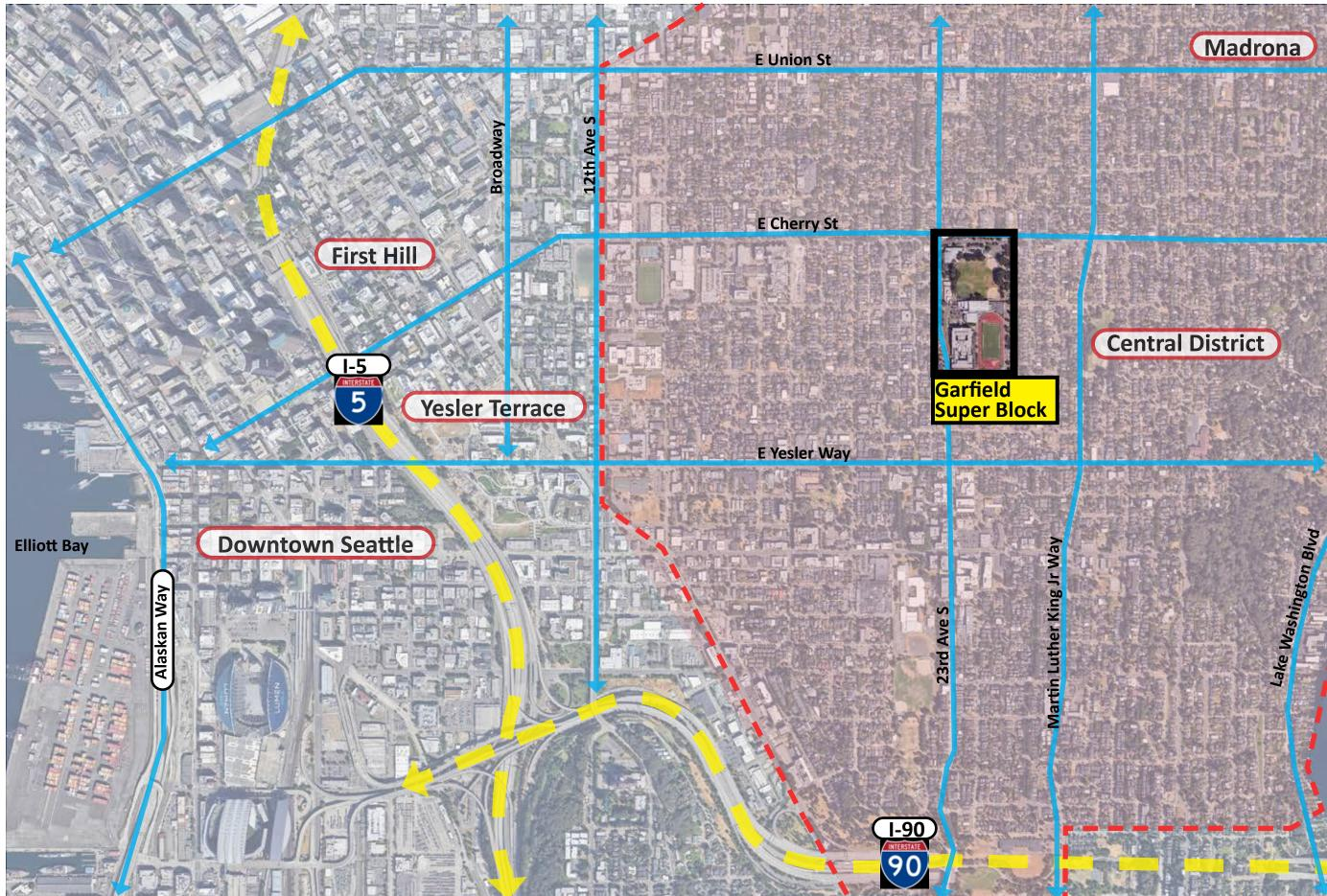


# 1 | PROJECT HISTORY



# **PROJECT HISTORY**

# 2 | PROJECT SITE



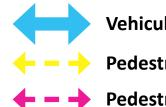
# **SITE LOCATION**



Lake Washington

# **EXISTING SITE CONDITIONS**

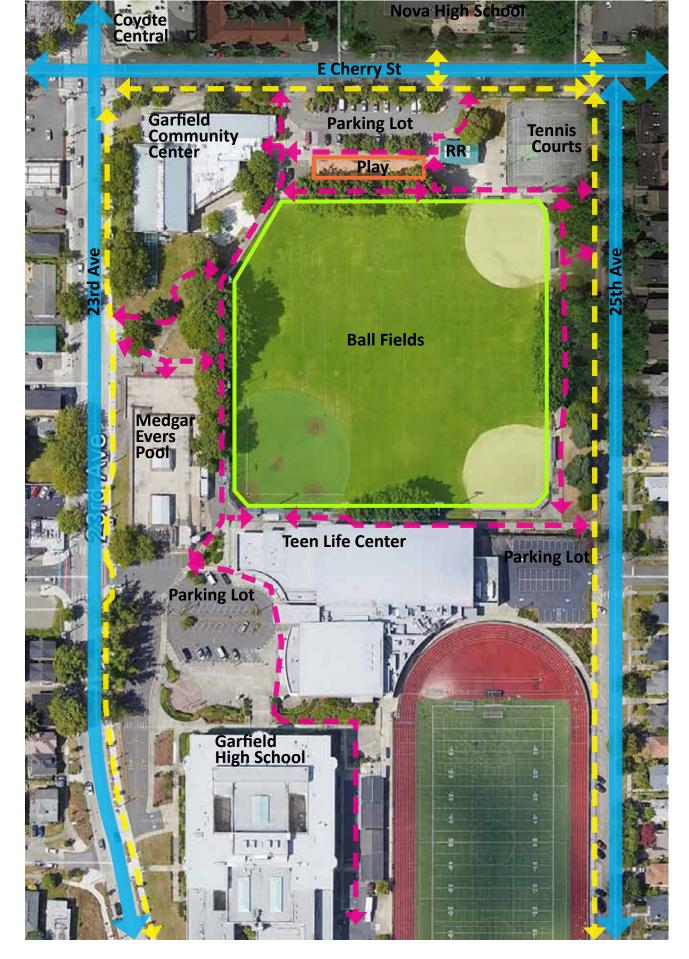
## LEGEND



Vehicular Access

**Pedestrian ROW Access** 

Pedestrian Site Access





















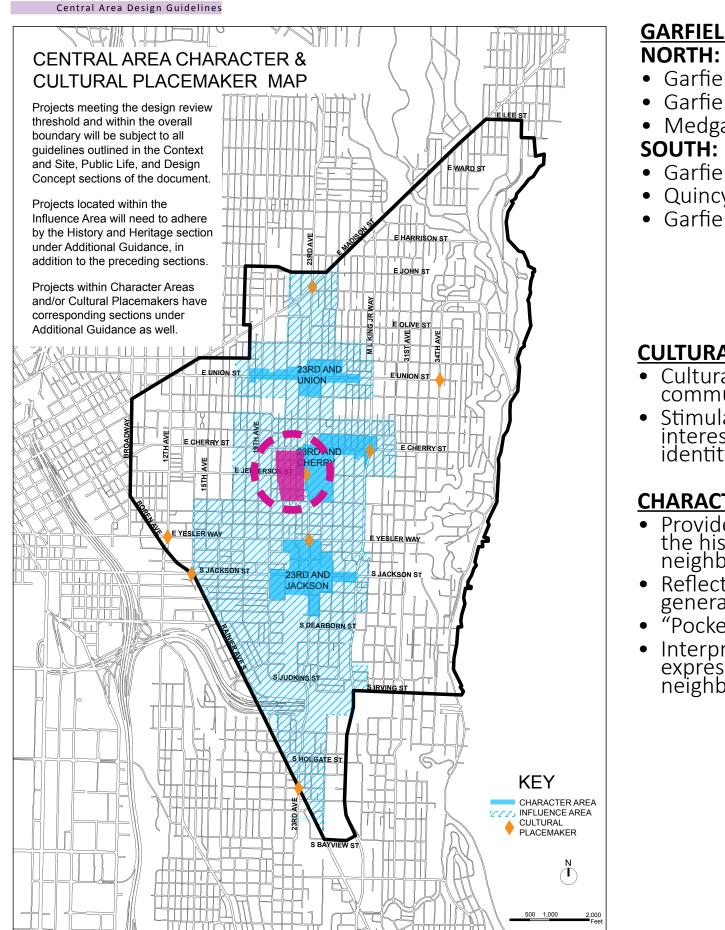
GARFIELD SUPER BLOCK PARK IMPROVEMENTS

# **EXISTING SITE CONDITIONS**





# **PROJECT NEIGHBORHOOD GOALS**



## **GARFIELD SUPER BLOCK CAMPUS**

• Garfield Park

• Garfield Community Center

• Medgar Evers Pool

• Garfield High School

• Quincy Jones Performing Arts Center

Garfield Teen Life Center

### **CULTURAL PLACEMAKERS**

 Cultural anchors for the surrounding community

• Stimulate activities and create visual interest to enahnce the Central Area's identity & provide a sense of arrival

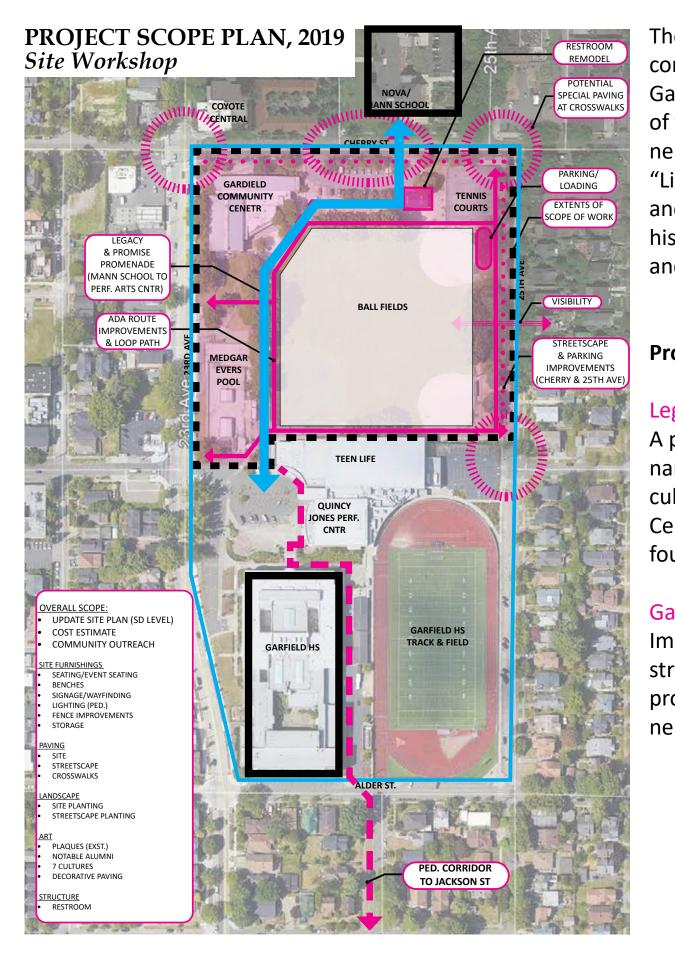
## **CHARACTER AREAS**

Provide design features to express the history & cultural heritage of the neighborhood

• Reflect racial, economic, and multi-generational character of the area • "Pockets of culture"

• Interpretive opportunities & visual expressions of art that tell the story of the neighborhood's history in engaging ways

# **PROJECT SCOPE & GOALS**



The Garfield Super Block Campus is comprised of Garfield High School and Garfield Park. Located at the heart of the Central Area this campus is the neighborhood's placemaking hub or "Little City Hall", known for its ethnic and racial diversity as well as a rich history of development for Cultural Arts and Heritage.

## **Project Focus:**

## Legacy & Promise Promenade

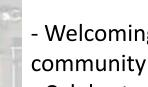
A pathway integrating art and narratives reflecting the immense cultural diversity and rich history of the Central Areas' seven ethnic groups of founding people.

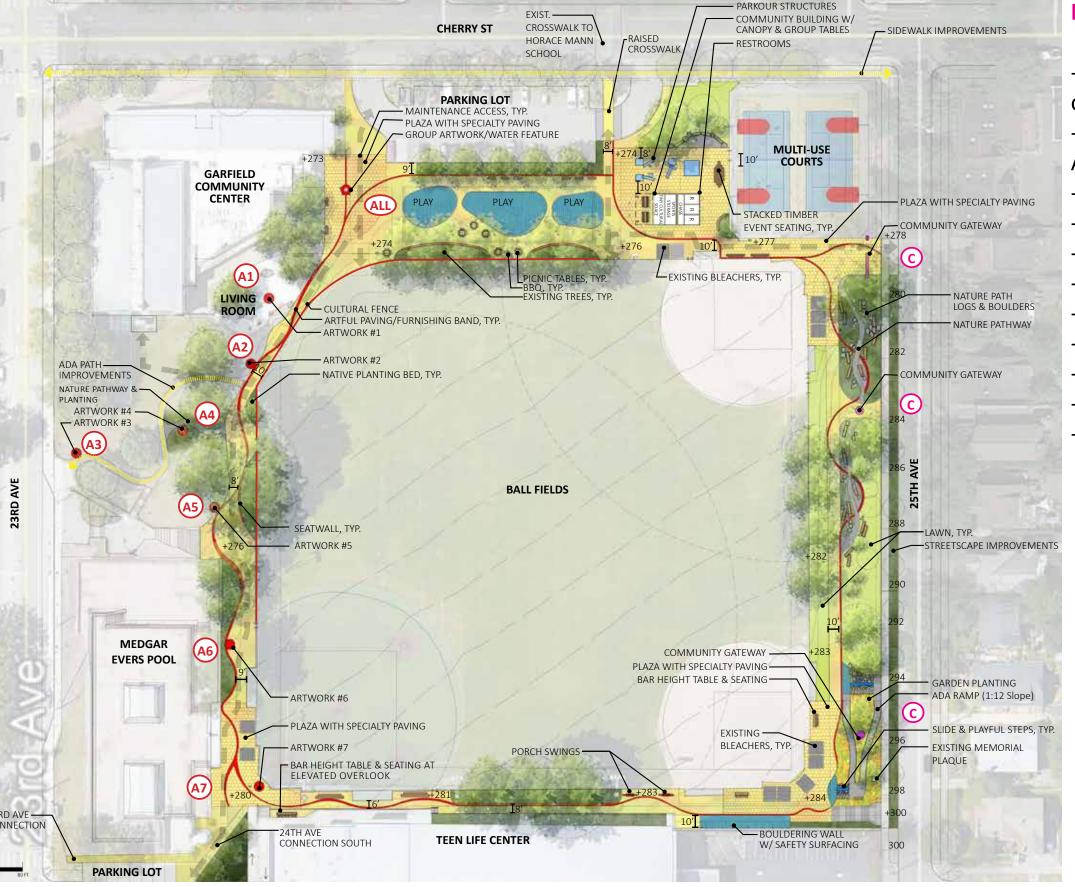
### **Garfield Park**

Improvements within the park to strengthen the overall site use and provide amenities that serve the neighborhood's diverse community.

# **3 | PRE-DESIGN**







HORACE MANN SCHOOL

**R BLOCK CAMPUS PLAN** 

COYOTE CENTRAL

DE IMPROVEMENTS

# **APRIL 2021 SDC MTG**

**Park Improvements** 

- Welcoming to neighborhoods diverse - Celebrate rich history of Central Area with Art along the Promenade - Accessible Loop Path - High quality Materials - paving, furnishings - Play/Parkour/Recreation (All-ages) - New comfort station - Covered gathering area - Game Viewing - Community event plaza spaces - Accessible entry at SE Corner - Garden like nature based experiences

O Art Work to unite all art elements. Focus on engaging youth and community to do art in a collaborative way



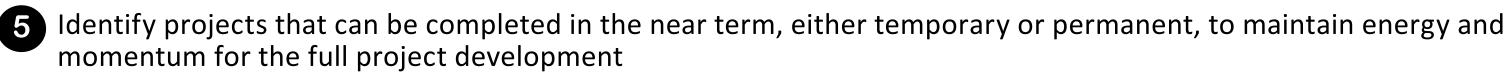
## Community Involvement

Continue to involve City departments, public agencies, and organizations as the project develops



# <u>Funding & Implementation</u> Identify realistic costs to complete the project; explore ways to close the gap between budget and design

Be innovative about identifying funding sources to provide a budget to complete the project



### **Community Involvement** 6

Continue to document the development process - highlighting successes and best practices - that can serve as an example for future projects.





## **PROVIEW COMMENTS** SDC COMMENT 2

<u>SPR SD PV COMMENT #14:</u> Consider: North: The proposed three small play pods divide the existing larger more flexible play area which limit play equipment design and children's free movement. It does not look like the small play pods will support a good swing area that is popular play items. The expanded pavement for picnic area will impact existing trees, decrease existing play areas, and cost more to construct. If picnic area near the play area is desired element, consider adding trees to adjacent plaza and create picnic area west / east of

<u>SPR SD PV COMMENT #15:</u> Required: North: Parkour activity is similar to fitness exercise, please study whether safety surfacing will be needed or not. If so,

SPR SD PV COMMENT #21: Required: Collaborate with Parks future planned renovation projects including 2022-2024 play area renovation, 2022/2023 tennis court resurfacing project (included as suggested site in pickleball pilot study), 2023 synthetic playfield turf replacement project (only carpet and infill).

SPR SD PV COMMENT #17: Required. Overall: Minimum path width for maintenance path is 8' wide. Backstop areas also require maintenance access. 6' wide path at east and south of playfield is not adequate for maintenance

<u>SPR SD PV COMMENT #23:</u> Required: Avoid entrance of slide next to sidewalk and close to street for safety concern. Slide entries shall be located outside of pedestrian circulation route. Design must incorporate wheelchair parking

<u>SPR SD PV COMMENT #23:</u> Required: SE: There are several handsome trees on the slope. The proposed accessible ramps shall not impact existing trees on slope. Prevent any short cut between accessible ramps.

# 4 COMMUNITY ENGAGEMENT & FUNDING

## **Community Events**
















## Art Academy





## **Community Events**

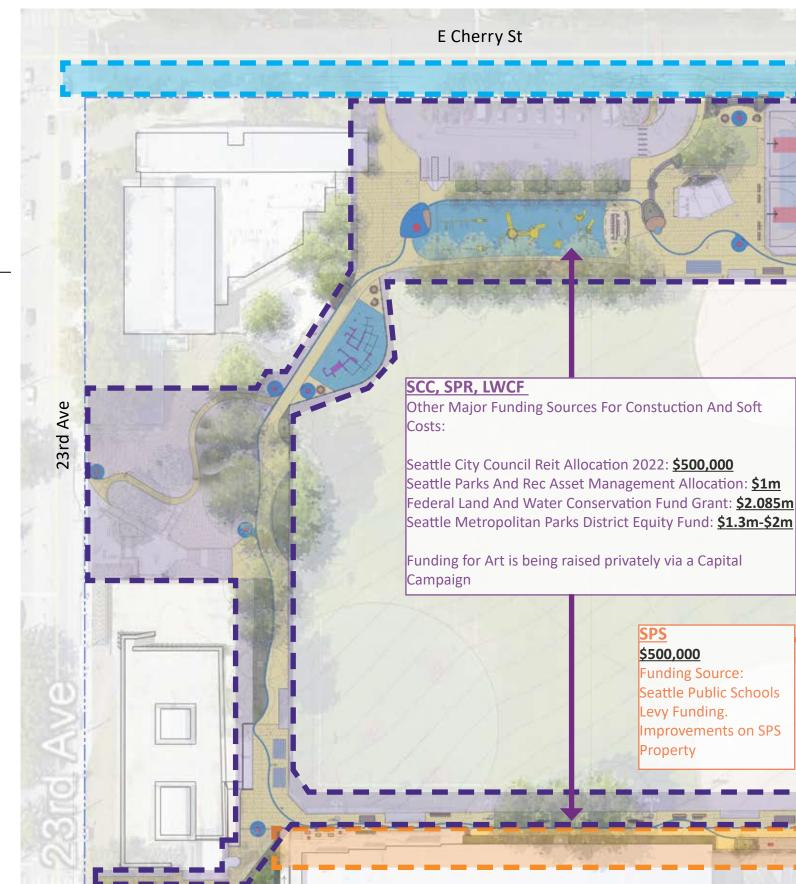




## **FUNDING & IMPLEMENTATION PLAN** SDC COMMENT 345

## COST ESTIMATE SUMMARY

Engineer's Estimate with Bid Additives	\$5.3 million
Construction Contingency (10%)	\$584,325
Estimating Contingency (10%)	\$584,325
Tax (10.5%)	\$543,250
Soft Costs (25%)	\$1.4 million
TOTAL PROJECT BUDGET	\$8.4 million
	ço.4 minori
+ SDOT ROW Funds	\$475,000
+ SDOT ROW Funds Art Funds	



Seattle Public Schools Improvements on SPS

HEALTHY STREETS Potential collaboration with healthy streets to install bike lane and street improvements at 25th and Cherry

Walk &

25th Ave

 $(\square)$ 

One Way Vehicle Β

> SDOT \$475,000 Funding source: SDOT Community Street Improvements Grant. Sidewalk, planting and pedestrian improvements along 25th Ave and Cherry St

> KING COUNTY \$209,837 Funding source: King County Parks Levy Healthy Communities Fund. Ramp construction

# 5 CURRENT 30% DESIGN

# **Overall Site**

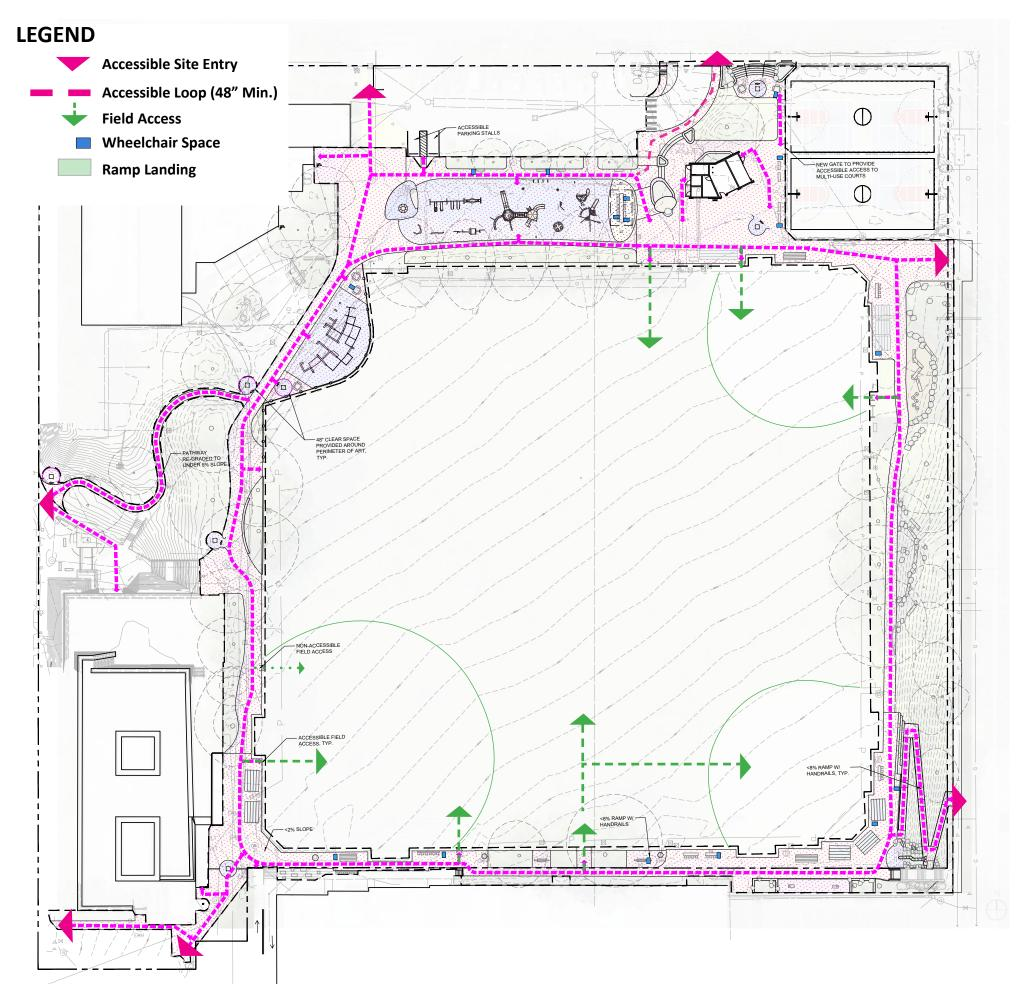


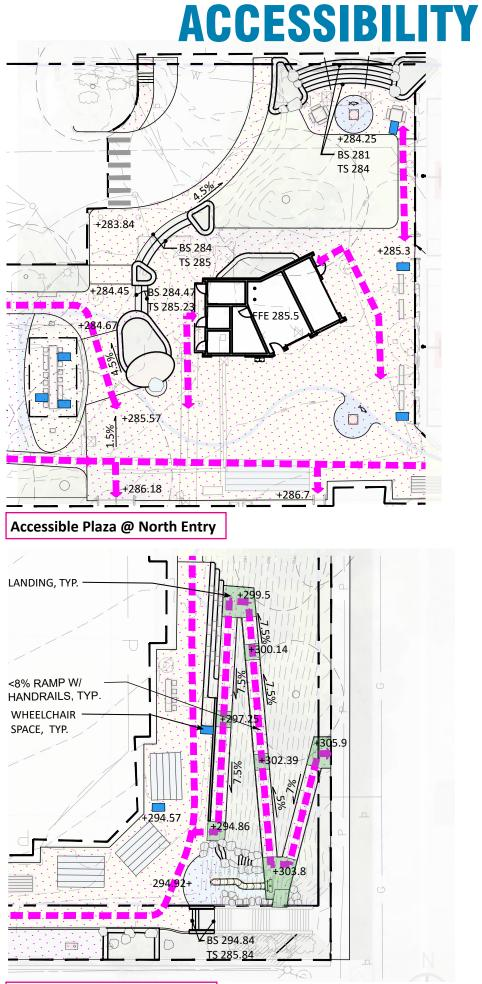


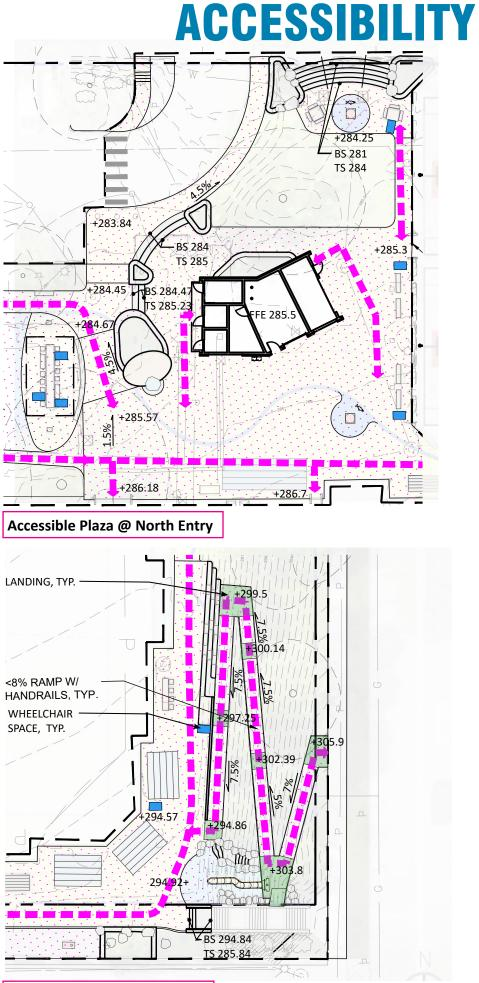
# **CURRENT SITE PLAN**

### **Project Goals:**

Accessible Loop Path
(High quality Materials - paving, furnishings)
Play/Parkour/Recreation (All-ages)
Art along the Promenade
New comfrort station
Covered gathering area
Accessible entry at SE Corner

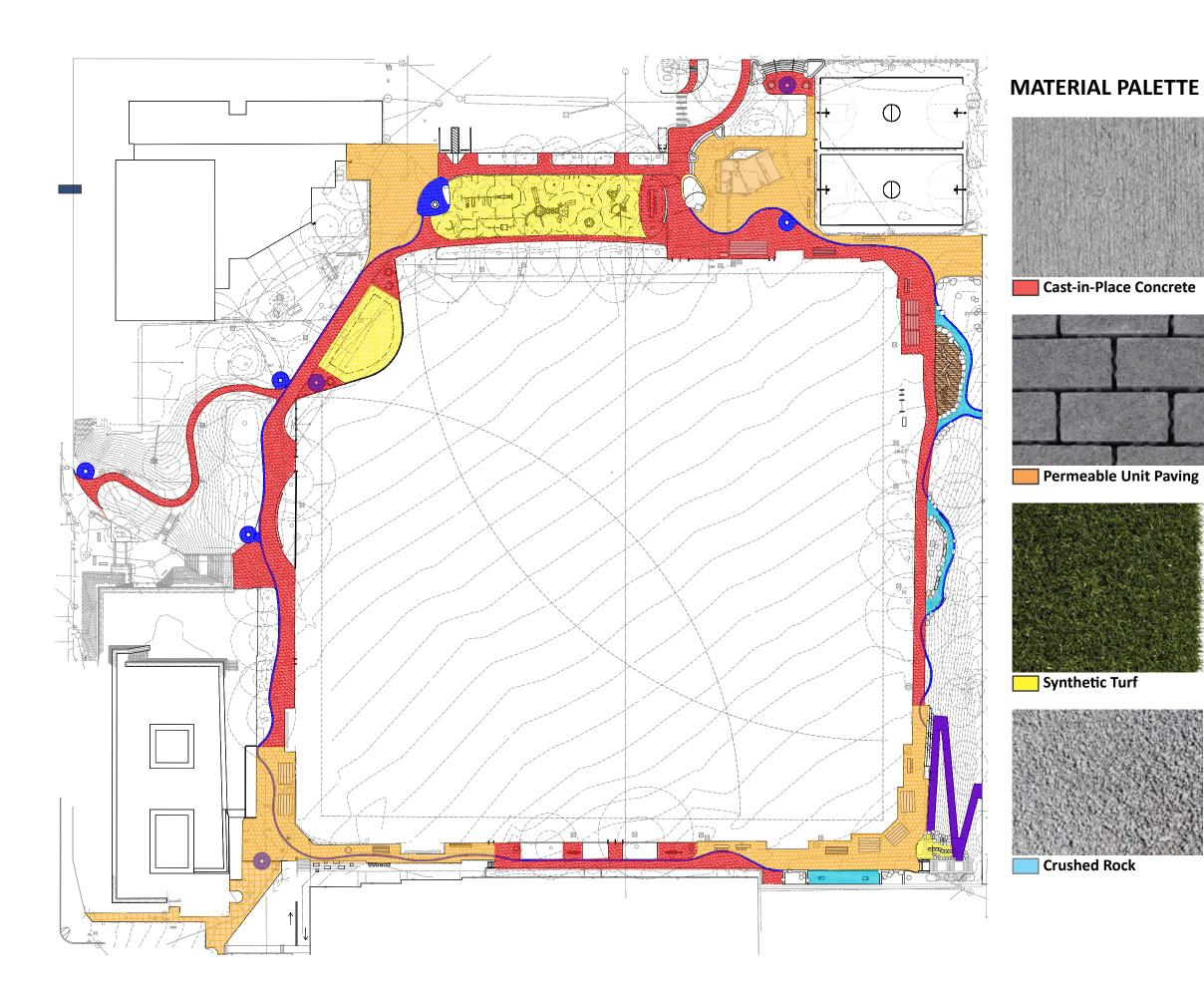






	/	
<u>.</u>	1.41	<u> </u>

Accessible Ramp @ SE Entry



## **HARDSCAPE PLAN**





Composite Decking



Mulch



**Poured In Place** 











## **Climate Adapted Garden**













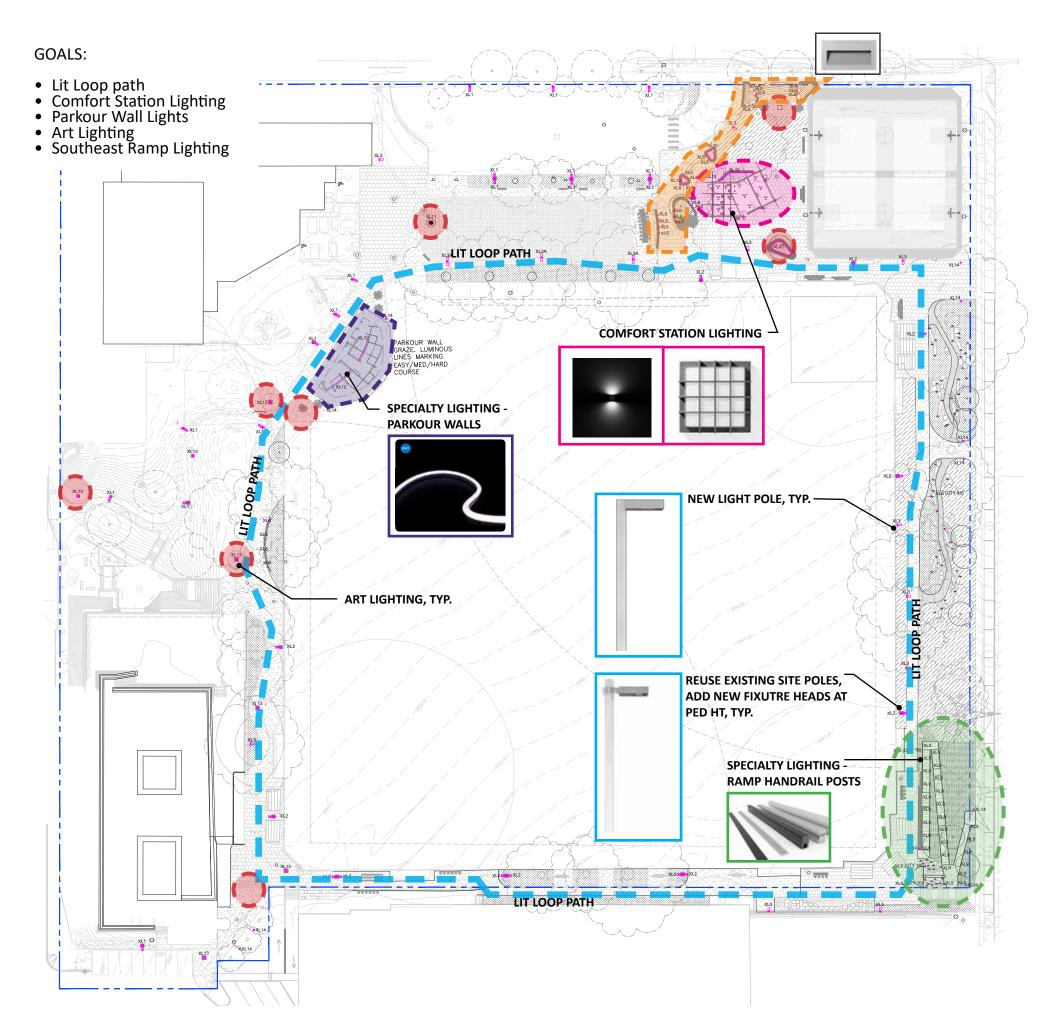


## 2:1 Replacement Trees

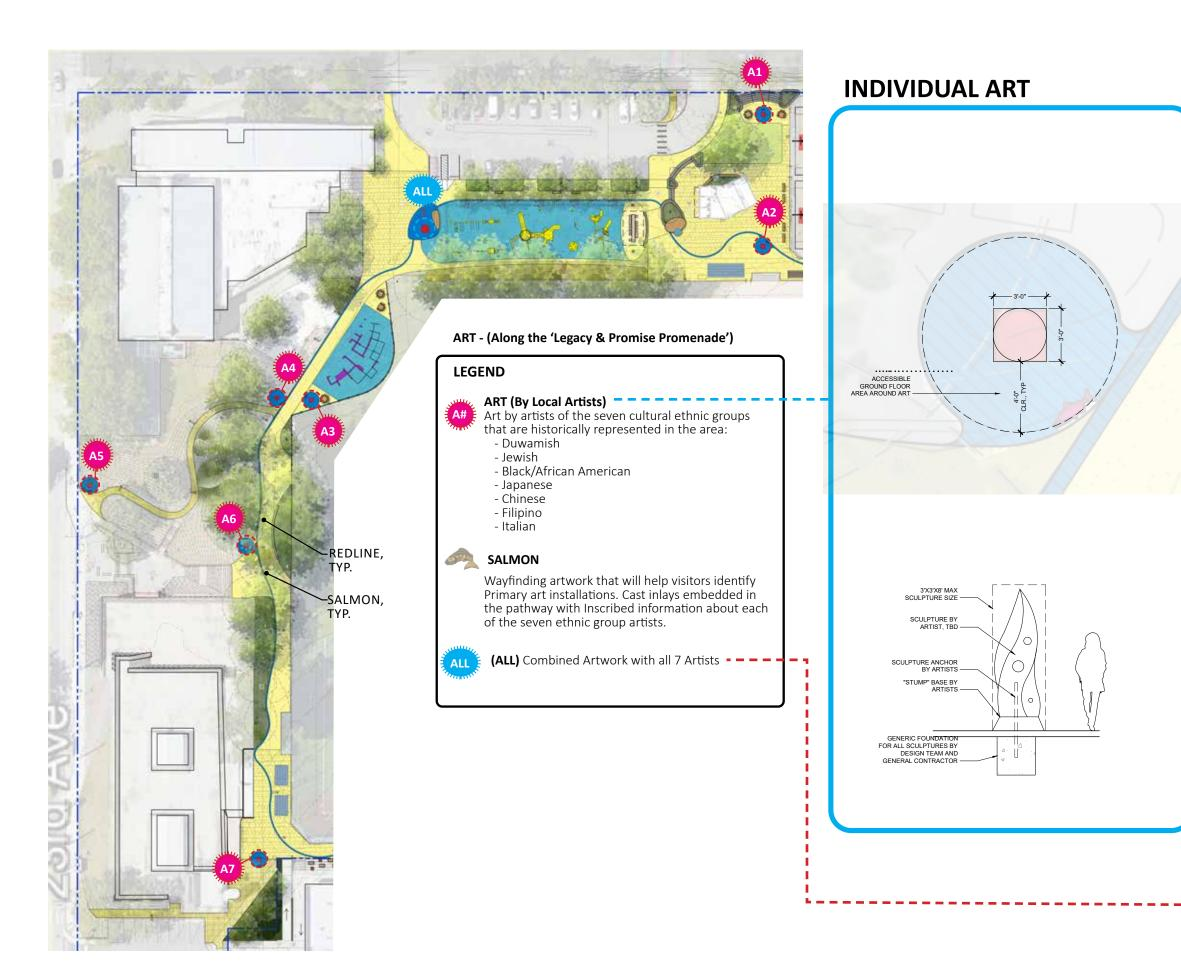


## Trees for Removal



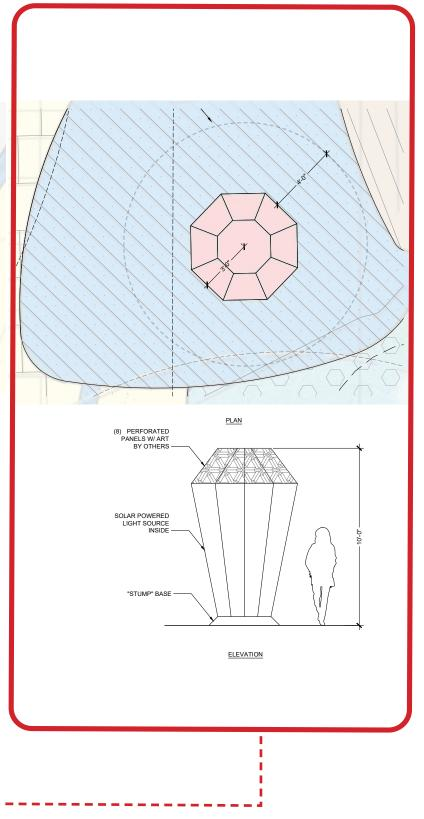






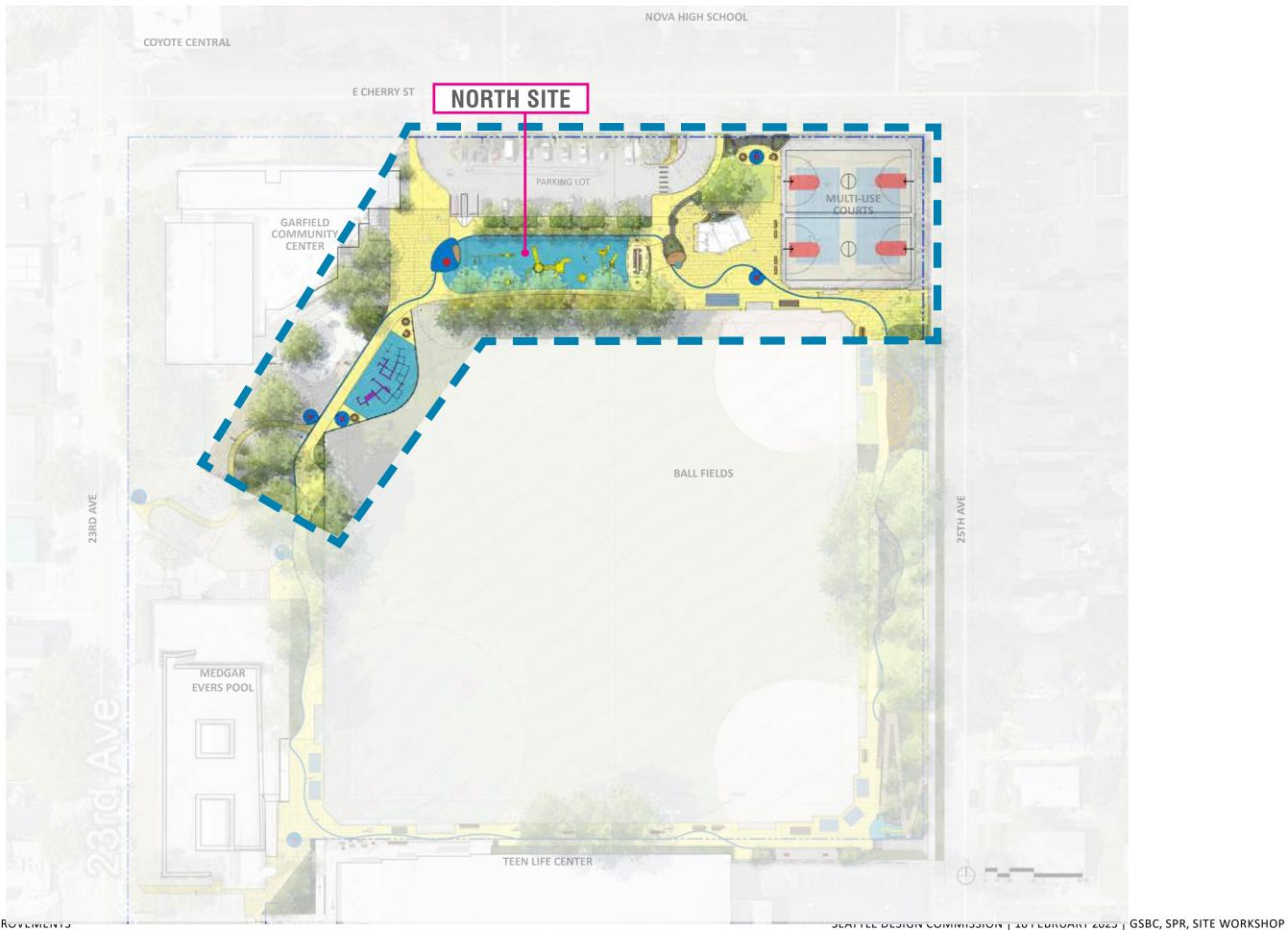


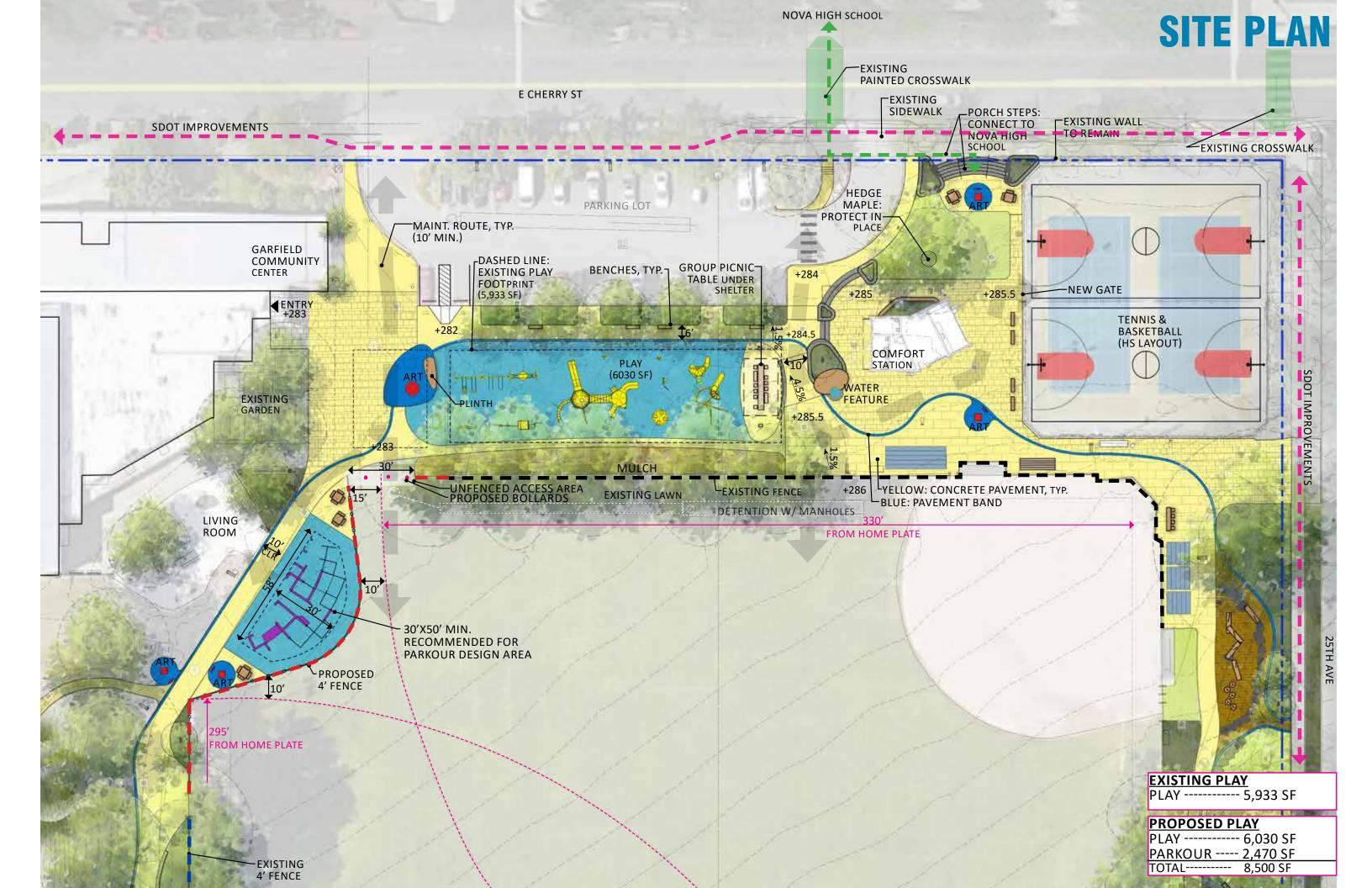
### **GROUP ART**

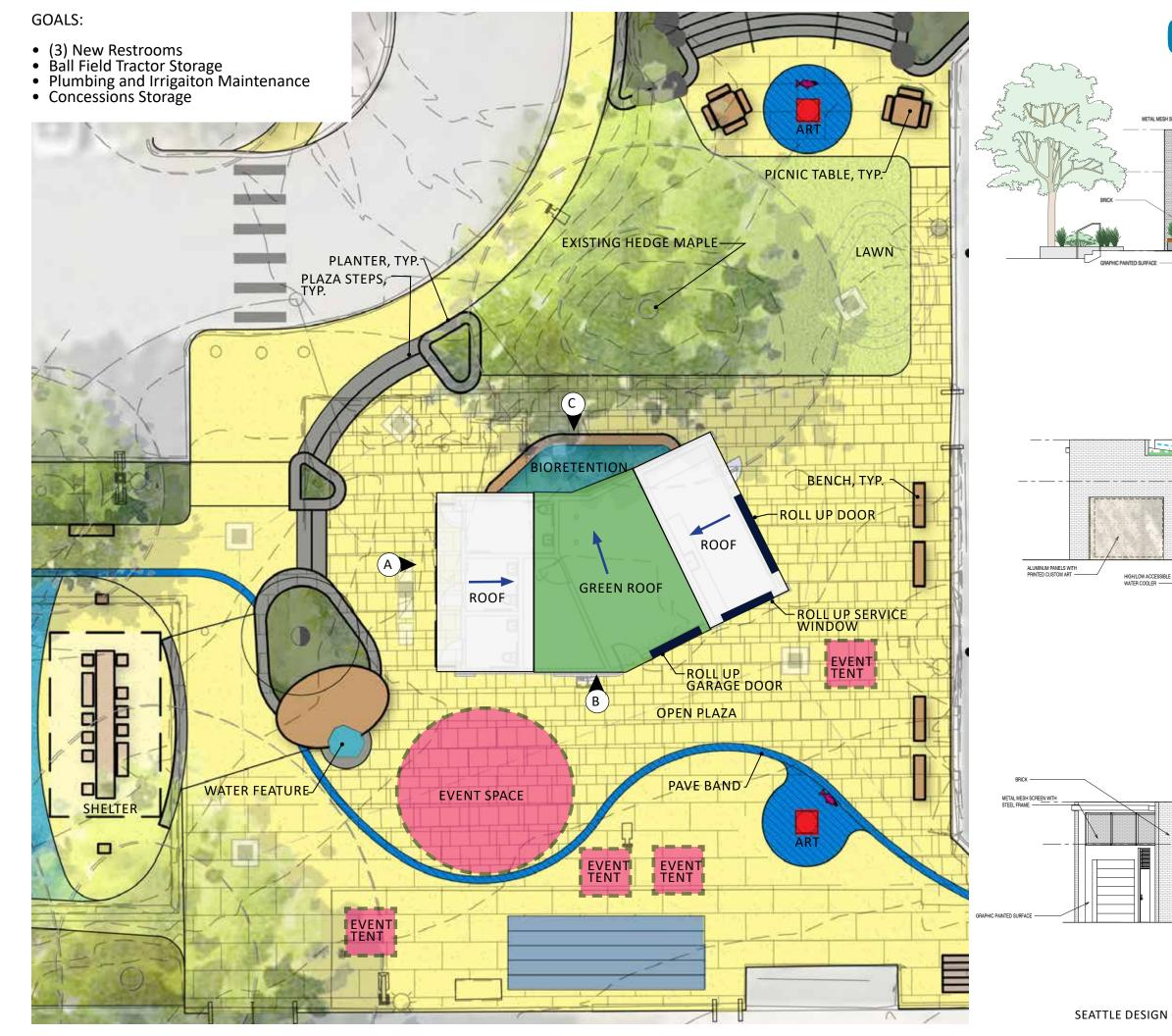


# 5 CURRENT 30% DESIGN

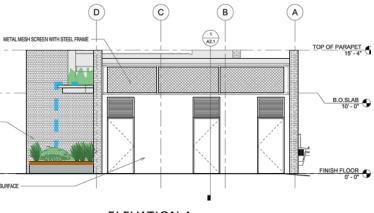
# North Site



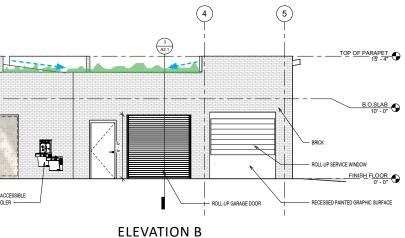


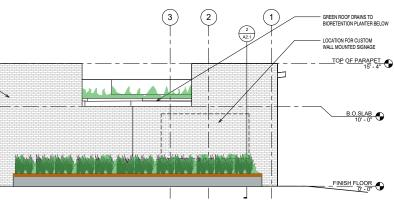


## **COMFORT STATION**



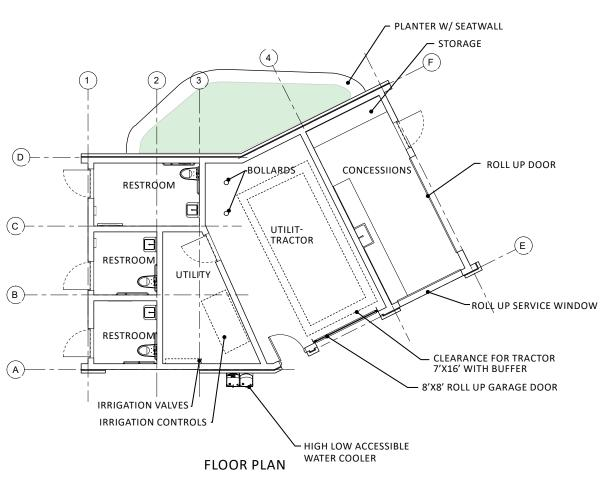
ELEVATION A






ELEVATION C





VIEW FROM THE PARKING LOT



VIEW FROM THE PICNIC SHELTER



AERIAL VIEW LOOKING NORTHWEST

# **COMFORT STATION**

### MATERIAL PALETTE

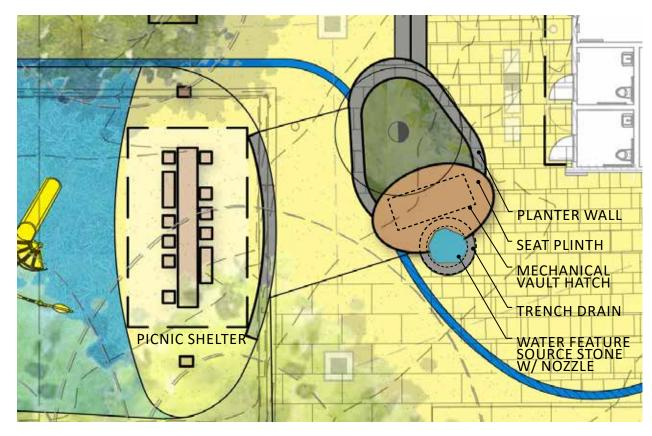


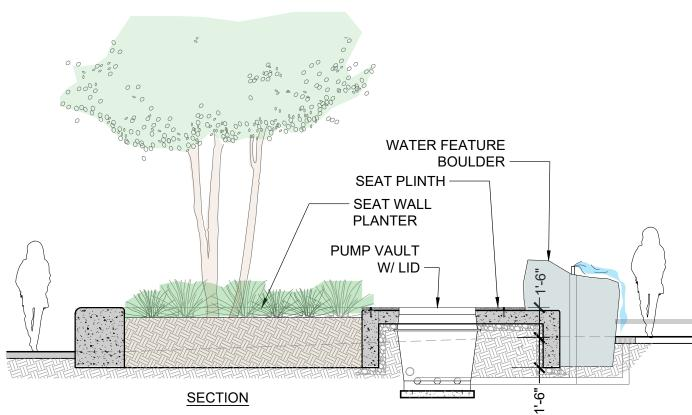
Brick, tile, signage, art, metal mesh, color

# **WATER FEATURE & PICNIC SHELTER**

### GOALS:

- Small Water feature w/ nozzle (Recirculating system)
  Pre-fabricated Picnic Shelter w/ large group table









## **GROUP TABLE**



GOALS:

- SwingSpinClimb



EXISTING PLAY PLAY ------ 5,933 SF

PROPOSED PLAY



## **COMMUNITY ENGAGEMENT**

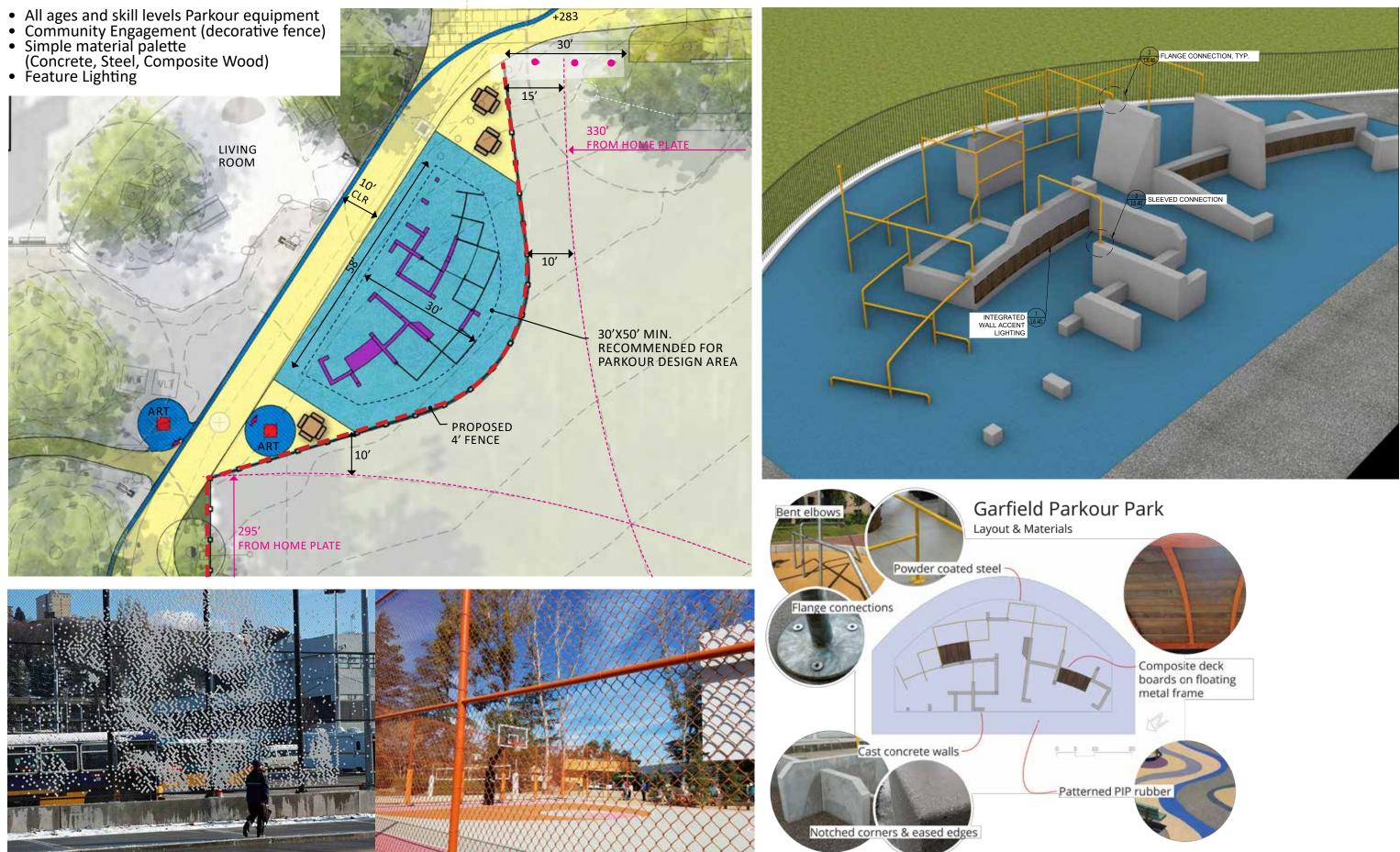




KOMPAN

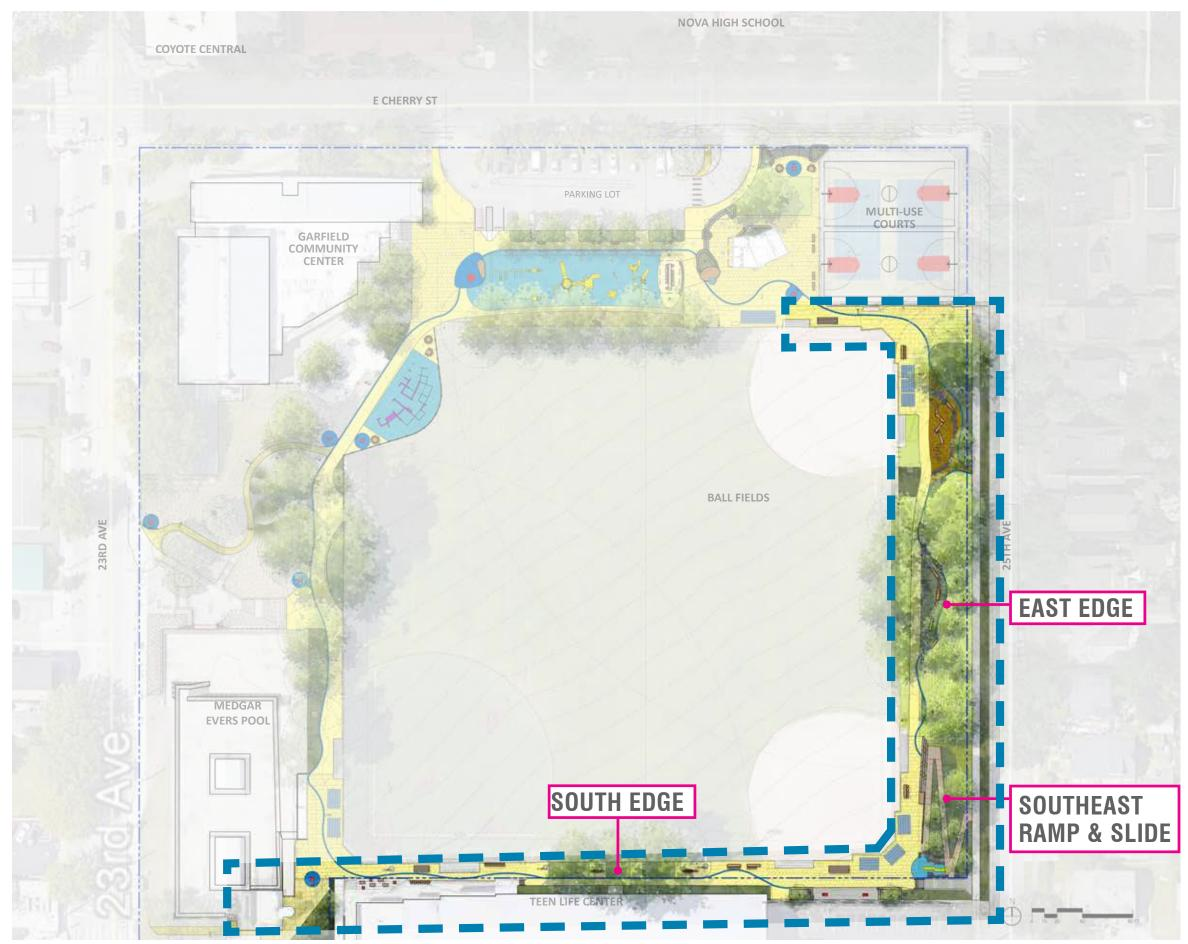


### GOALS:



## PARKOUR

# 5 | CURRENT 30% DESIGN South & East Site

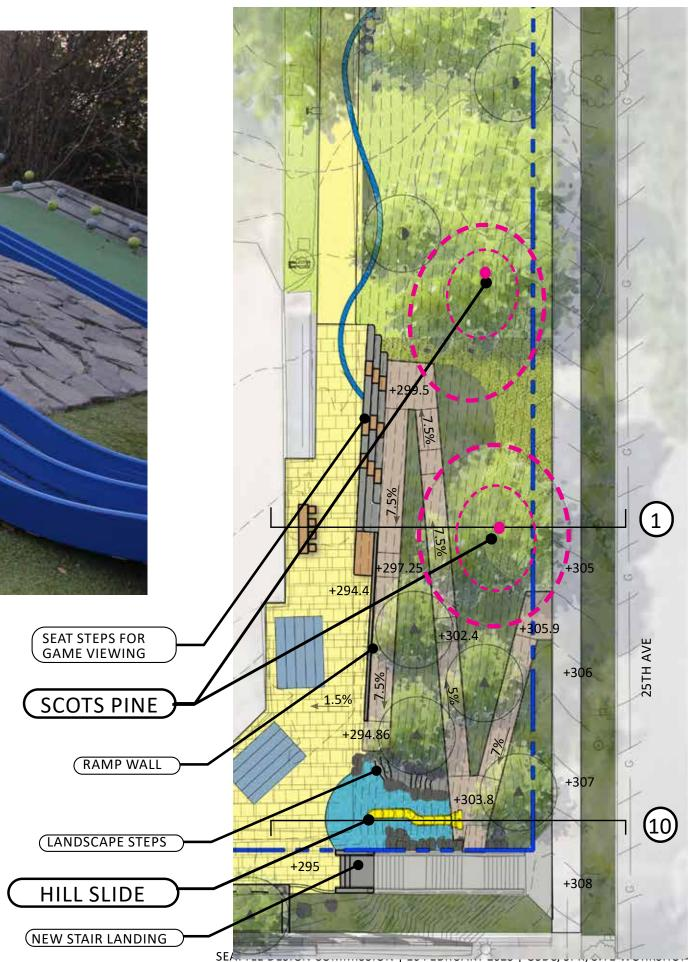




# **SOUTHEAST RAMP & SLIDE**







GARFIELD SUPER BLOCK PARK IMPROVEMENTS

### RAMP WALLS: RAMP PATHWAY

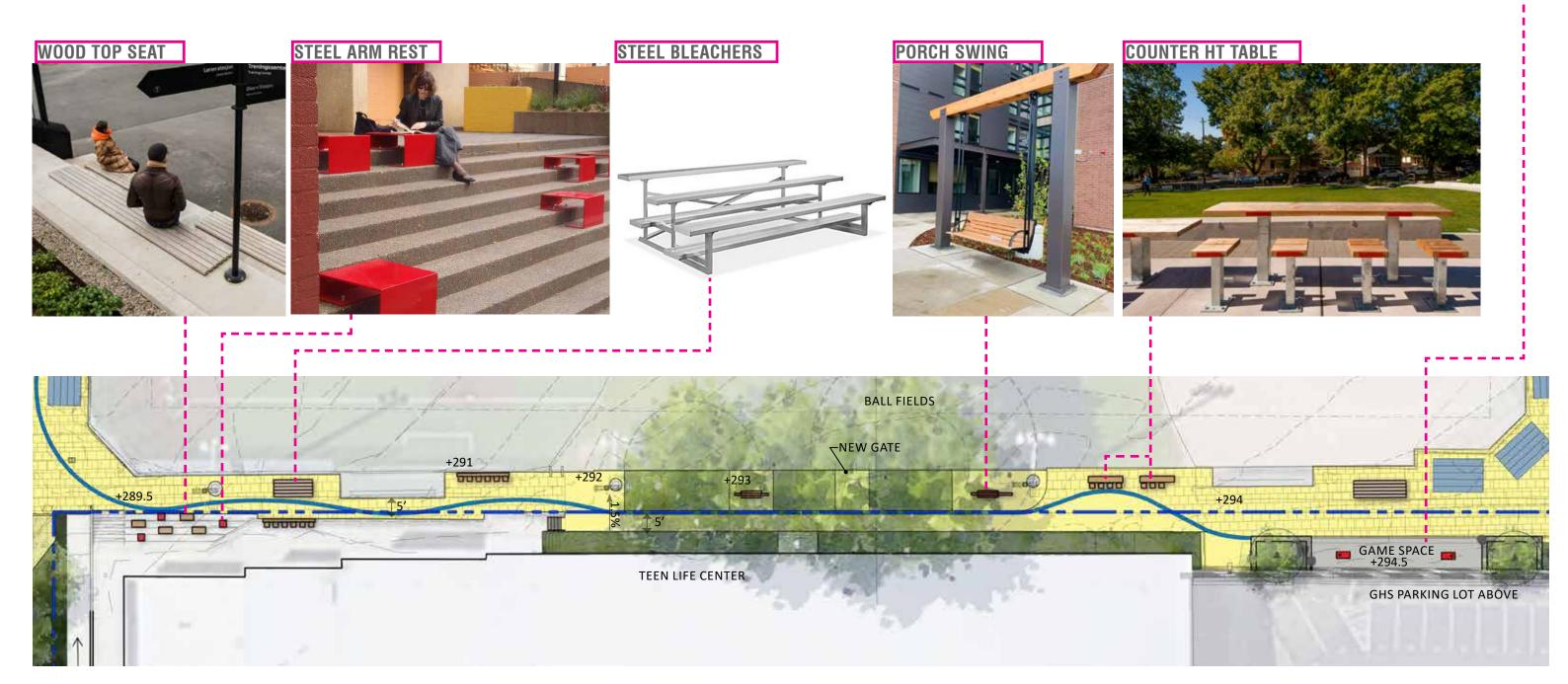






## **SOUTHEAST RAMP & SLIDE**





# **SOUTH SITE PLAN**

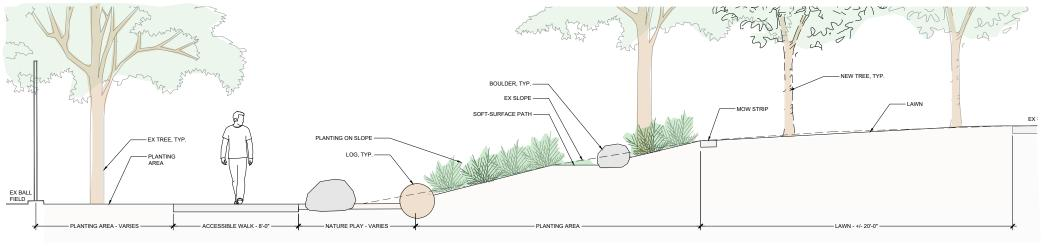


### STEEL BLEACHERS



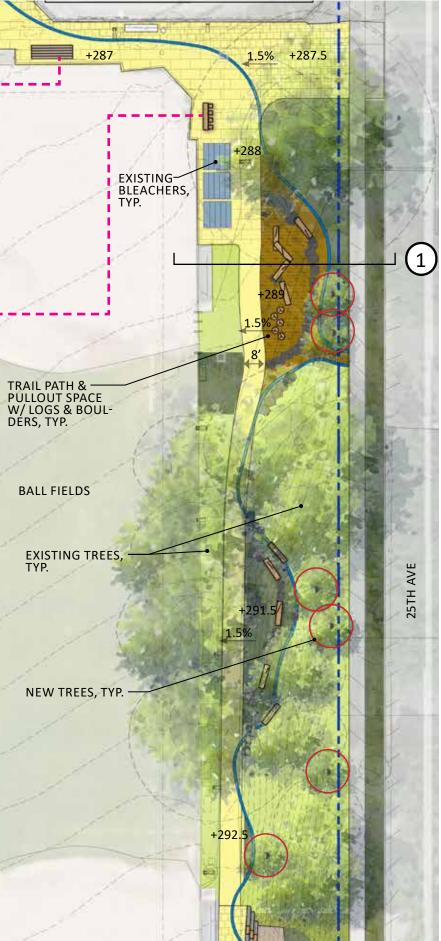






EAST SIDE NATURE PATH-FACING N (1)-

# **EAST SITE PLAN**







Keeping the momentum in 2023

January – Forming the Art Advisory Team

January 16<sup>th</sup> - Annual MLK Celebration, Rally, and March at Garfield High School: Updated design work shared with public January 21<sup>st</sup> and 28<sup>th</sup> – Public Arts Academy

Jan 31<sup>st</sup> - Proview meeting with Seattle Parks and Recreation Department-100% Design Development.

February 16<sup>th</sup> - Seattle Design Commission Presentation

April 3<sup>rd</sup> – RFQ Call to artists